PA	RKS WITH TRAILS	ADDRESS	LENGTH
1	Conner Park	408 Old Waco Dr.	0.33
2	Echo Village Trail	5030 Stonehaven Dr.	0.50
3	FM 2305 Hike & Bike	W. Hwy. 2305	5.00
4	Friar's Creek Hike & Bike #1	5000 S. 5th St.	3.65
5	Friar's Creek Hike & Bike #2	2 2264 S. 5th St.	0.70
6	Jackson Park	925 N. 4th St.	0.50
7	Jaycee Park	2302 W. Avenue Z	0.43
8	Jefferson Park	2310 Monticello Rd.	0.25
9	Jones Park	1102 W. Avenue H	0.33
10	Lions Park	4320 Lions Park Rd.	2.00
11	Miller Park	1919 N. 1st St.	0.75
12	Oak Creek Park	2304 Forest Trail	0.25
13	Optimist Park	820 W. Munroe Ave.	0.25
14	Pepper Creek Hike & Bike	W. Hwy 2305	3.50
15	Silverstone Park	404 Waters Dairy Rd.	0.50
16	South Temple Park	5000 S. 5th St.	0.75
17	Terrace Gardens Park Trail	2015 Linwood Rd.	0.25
18	Valley Ranch Park	7211 Dubose Rd.	0.37
19	West Temple Park	121 S. Montpark Rd.	1.00
20	Western Hills Park	4420 Gazelle Trail	0.25
21	Wilson Park	2205 Curtis B. Elliott Dr.	1.75
22	Woodbridge Park	3620 Whispering Oaks	0.50
23	Wyndham Hills Trail	708 Wyndham Hill Pkwy.	0.65

#### **OTHER SITES OF NOTE Useful Contact Information**

Fire, Police & Ambulance **EMERGENCIES Dial 911** 

> Non-Emergencies 254.298.5500

**Animal Services Dept.** 254.298.5732

Streets, Sewers, Water Leaks, Alleys & Sidewalks

254.298.5611 To Report Graffiti

254.298.5500

#### **Temple Parks & Recreation** 2 N. Main St. Suite 201

254.298.5690 Templeparks.com

24 - Railroad & Heritage Museum 315 W. Avenue B

25 - Visitor Center 315 W. Avenue B

26 - Sammons Golf Course 2727 W. Adams Ave.

27 - Summit Recreation Center 620 Fryers Creek Cir.

28 - Lions Junction Family Water Park 5000 S. 5th St.

29 - Miller Springs Nature Center Hwy. 2271 N. of Lake Belton Spillway 260 acre natural area with scenic overlooks, natural winding trails, water ways and wildlife.

trail to enjoy near you.

6th Street **BELTON** 



18 h

# TRAIL ETIQUETTE

95

Temple 'RAILS MAP

Be courteous to other trail users regardless of speed, skill level or mode of travel (e.g. bicycle, wheelchair or on foot). Use no more than half of the trail. Do not block the flow of other users.

Leave no trace. Carry out what you carry in.

Keep to the right, except when passing. When paths are crowded, slow down and always yield to pedestrians and slower moving traffic.

Pass on the left. Give an audible signal before passing either by voice (e.g. "On Your Left!") or other means (e.g. ringing a bell). Pay special attention when passing children and pets.

Stopping: Move to the right when **stopping.** If possible, step off the trail. Be cautious of others approaching from behind and make sure they know you are pulling over.

Be Predictable. Travel in a consistent and predictable manner. Always look behind you before changing positions on

Obey all traffic signs and signals. Use extra caution where trails cross streets. Stop at all signs and intersections. When entering or crossing a trail, look both ways and yield to other users.

All Temple trails are pet friendly. Owners must clean up after their pet

23

93

5th

There is **No Smoking** in all City of Temple Parks and Trails.

**Conner Park** 

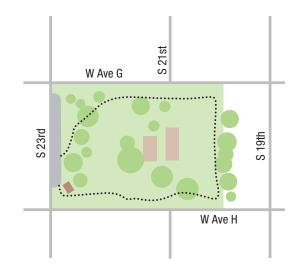
408 Old Waco Dr. Concrete 0.33 miles

This looped trail surrounds a farm themed play area with several whimsical sculptures, seating areas and shade trees, along with a wildflower meadow and monarch butterfly



**Jones Park** 1102 W. Avenue H (n) Concrete 0.33 miles

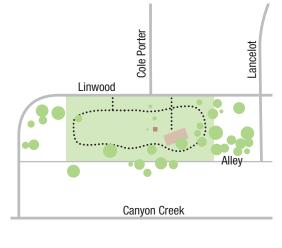
This crushed granite trail loops around old growth shade trees, a playground and picnic



# **17** Terrace Gardens **Park Trail**

2015 Linwood Rd. Concrete 0.25 miles

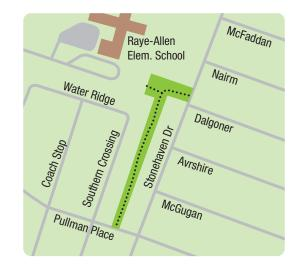
This small neighborhood park trail features a play area, seating area, and shade trees along the route.



### **Echo Village Trail**

5030 Stonehaven Dr. Concrete 0.50 miles

This trail connects two small pocket parks. one of which features nature themed play areas, a pavilion, seating areas and shade



# **Lions Park**

4320 Lions Park Rd. Concrete 2.00 miles

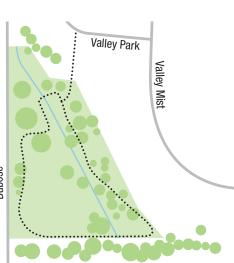
This serene trail meanders through multiple types of landforms including wetland areas and a preservation pecan tree grove. It also features incredible views from higher elevations in the park, a fishing pond, dog park, baseball fields, accessible playground and an amphitheater.



# Valley Ranch

7211 Dubose Rd. 🕥 Concrete 0.37 miles This looped trail located in a flood plain full of old growth trees also contains a playground,

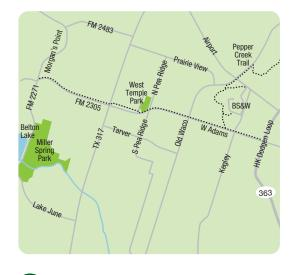
seating areas and changing topography.



### FM 2305 Hike & Bike

W. Hwy. 2305 Concrete 5.0 miles

This highly used hike and bike path runs parallel to FM 2305. This trail also connects other parks and trails in area.



#### **Miller Park** 1919 N. 1st St. **(1)** Concrete 0.75 miles

Located in one of Temple's most popular

parks, this trail wraps around a scenic pond. as well as a monarch butterfly habitat, and features a skate park, exercise stations, pavilions, playground and splash pad along the wav.



# **West Temple**

#### Park 121 S. Montpark Rd. Concrete 1.00 miles

This crushed limestone trail meanders around a playground with splashpad, soccer fields and through a mott of trees.



## 4 Friar's Creek Hike & Bike #1

5000 S. 5th St. (1) 65 Concrete 3.65 miles This hike and bike path was constructed

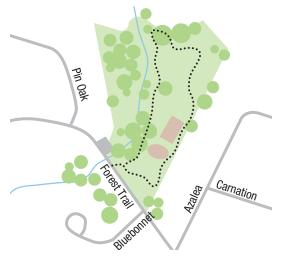
through a Texas Park & Wildlife grant in partnership with the City. Friar's Creek is a designated wetland, which provides habitat to water fowl, wildlife and native flowers.



#### 12 Oak Creek Park 2304 Forest Trail Concrete 0.25 miles

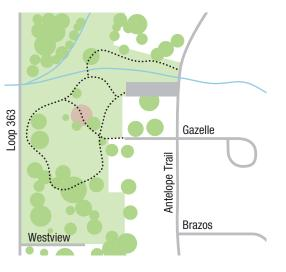
Along this looped trail you will find a farm

themed park and playground featuring a sculpture of the Pig Family, a local favorite. Along your route, you will also find exercise stations, a basketball court, pavilion and shade trees.



### Western Hills Park

4420 Gazelle Trail n Concrete 0.25 miles Along this trail, there are five nature themed play nodes with a shaded play area, pavilion and abundant landscaping.



## 5 Friar's Creek Hike & Bike #2

2264 S. 5th St. Concrete 0.70 miles

This highly landscaped and manicured trail runs along Friar's Creek. There is a monarch butterfly habitat, pond with fountain, and has ample seating. All plants along the route are native and feature identification markers.



#### 13 Optimist Park 820 W. Munroe Ave. (1) Concrete 0.25 miles

Along this looped trail vou will find a

dinosaur themed playground, shade trees, pavilion, and seating areas. A soccer field is centrally located within the trail.



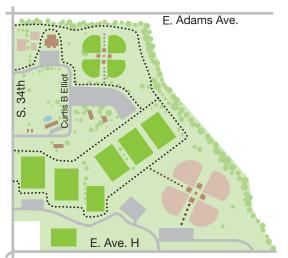
#### Wilson Park 2205 Curtis B. Elliott (n) Concrete 1.75 miles

butterfly habitat along the way.

complexes which include soccer fields, baseball and softball complexes, a shaded basketball court, tennis courts, a rec center

This trail meanders through multiple athletic

and pool. You will also find a monarch



E Jackson

Jackson Park

925 N. 4th St. 🕥 Concrete 0.50 miles

Located in one of Temple's oldest parks, this

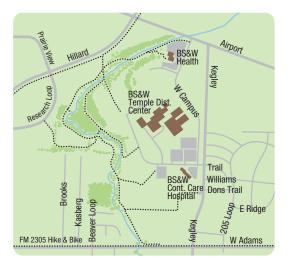
looped trail, features a playground, pavilion,

garden, historic bridges and ample shade

# **Pepper Creek** Hike & Bike

W. Hwy 2305 Concrete 3.50 miles

One of Temple's most beautiful trails is routed along the creek and travels along wooded areas. With a width of 12 feet it is truly a Hike and Bike Trail. Along the way you will find waterfalls, sculptures, seating areas, as well as marked native plants to the area.



#### **22** Woodbridge Park 3620 Whispering Oaks ( Concrete 0.50 miles

One of Temple's most serene trails. After crossing a covered wooden bridge, this previous concrete trail wanders along a beautiful pond. Further along the trail, you will find a pergola placed upon a 200 year old silo foundation from when the area was originally

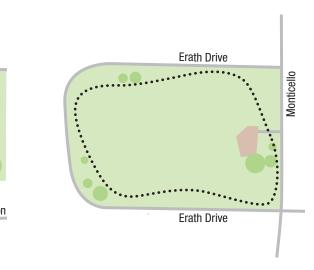
farmed. Limestone blocks are used for seating amongst the shade trees.



# Jaycee Park

2302 W. Avenue Z (1) Concrete 0.43 miles

Along this looped trail, you will find a large space themed playground and splash pad, exercise stations for all ages, play areas and a pavilion.



8 Jefferson Park

2310 Monticello Rd. (1) Concrete 0.25 miles

This small neighborhood park trail features a

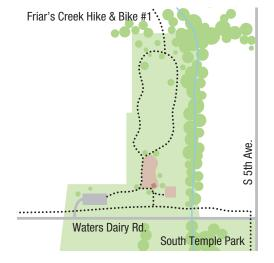
pirate themed playground, exercise stations,

pavilion, seating areas and shade trees.

#### **15** Silvertone Park 404 Waters Dairy Rd. (n) Concrete 0.50 miles

Along this small asphalt trail, you will

find a picnic pavilion, seating areas and shade trees.



**23** Wyndham Hills Trail 708 Wyndham Hill (1) Concrete 0.65 miles

Wyndham Hills Park Trail is a looped trail that connects with South Temple Park. Benches, foot bridges and tree plantings add interest and make for a very enjoyable walk.



## **South Temple** Park

5000 S. 5th St. (1) Concrete 0.75 miles

This trail meanders along Friar's Creek and features shaded seating areas, bridges, and a championship 18-basket disc golf course. This trail is also part of Friar's Creek Hike & Bike Trail #1 and continues to Wyndham Hills Trail.



#### TempleParks.com

